
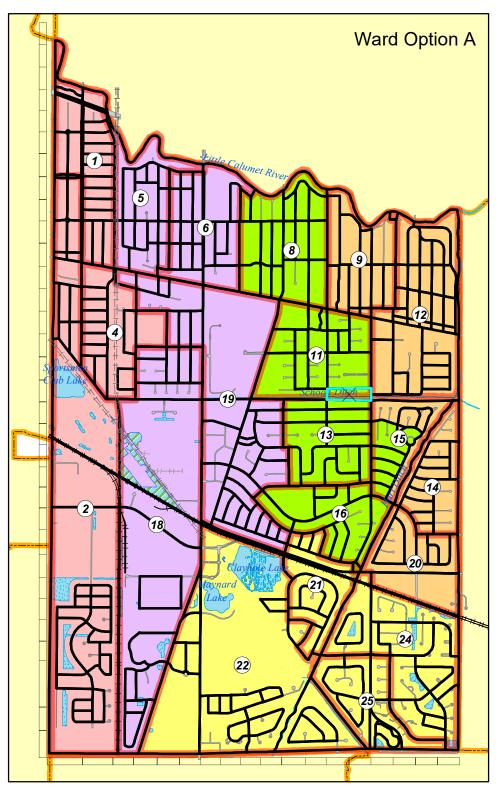


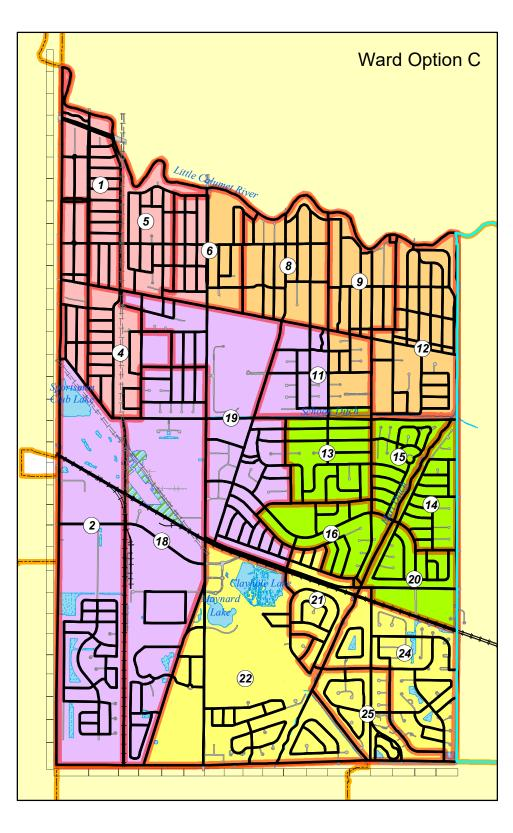


Current and Propsed Ward Map









	Current		
	Wards	Option A	Option C
Ward 1	5,081	4,917	5,010
Ward 2	4,271	4,962	4,797
Ward 3	4,130	4,559	4,707
Ward 4	4,273	4,803	4,727
Ward 5	5,612	4,653	4,653
TOTAL **	23,367	23,894	23,894
Maximum	5,612	4,962	5,010
Minimum	4,130	4,559	4,653
Difference	1,482	403	357
% Diff based on Minimum	35.88%	8.84%	7.67%
% Diff based on Maximum	26.41%	8.12%	7.13%
% Diff based on Total Pop	6.34%	1.69%	1.49%

^{**} Current ward populations shown missing 527 count due to one census block residing within the boundaries of both Ward 1 and Ward 2

Ward	Count	OPTION A Description
1	4917	All of Precincts 1, 2, 4,
2	4962	All of Precincts 5, 6, 18 and 19
3	4559	All of Precincts 8, 11, 13, 16 and Precinct 15 south of Independence Drive
4	4803	All of Precincts 9, 12, 14, 20 and Precinct 15 north of Independence Drive.
5	4653	All of Precincts 21, 22, 24, and 25

Variance = (4962-4559)/4559 = 8.84%

Ward	Count	OPTION C Description	
1	5010	All of Precincts 1, 5, all of Precinct 4 except east of Harrison, Precinct 2 north of Timrick, Precinct 6 west of Calumet	
2	4797	All of Precincts 18 and 19, Precinct 2 south of Timrick, Precinct 4 east of Harrison, Precinct 11 west of Glenwood	
3	4707	All of Precincts 13, 14, 15, 16 and 20.	
4	4727	All of Precincts 8, 9, and 12. Precinct 6 east of Calumet, Precinct 11 east of Glenwood	
5	4653	All of Precincts 21, 22, 24, and 25	

Variance = (5010-4653)/4653 = 7.67%