

PLAN COMMISSION STAFF REPORT

To: Members of the Plan Commission

From: Tom Vander Woude, Planning Director

Meeting Date: September 14, 2021

Agenda Item: PC Docket No. 21-012

PC Docket No. 21-013 PC Docket No. 21-014

Applications: 21-012 Planned Unit Development Amendment

21-013 Commercial Subdivision Preliminary Plat

21-014 Development Plan Approval

Hearing: PRELIMINARY HEARING

Summary: Hospitality Project Services requesting an amendment to the Lake Business

Center PUD, approval of the 2nd Resubdivision of Lot 1 of Lake Business Center Subdivision, and approval of a development plan to permit the development of a Home2Suites hotel at 9200 Calumet Ave. in the Lake Business Center PUD

Applicant: Hospitality Project Services represented by Darci Pellom of Cripe

Architects and Engineers

Property Address: 9200 Calumet Avenue

Current Zoning: Planned Unit Development

Adjacent Zoning: North: SD-PUD

South: SD- PUD East: SD- PUD West: SD- PUD

Action Requested: Schedule public hearing

Additional Actions Required: Public hearing

Findings of fact Approval of final plat

Town Council approval of PUD amendment

Staff Recommendation: Schedule public hearings

Attachments:

- 1. Project Narrative
- 2. Plat of Survey prepared by Cripe dated 08.26.2021
- 3. Updated Parking Analysis for Lake Center Business PUD prepared by Cripe dated 08.25.2021
- 4. Vicinity Map
- 5. Home2Suites by Hilton civil plan set prepared by Shrewsberry dated 07.22.2021
- 6. Site Development Hydraulic Narrative prepared by 06.29.2020
- 7. Home2Suites Munster, Indiana architectural renderings dated 06.18.2020
- 8. Trash enclosure plan and details
- 9. Exterior Elevations prepared by Cripe dated 06.01.2020
- 10. Site photometric plan 06.29.2020
- 11. Light fixture specification sheets
- 12. Landscape plan prepared by Hitchcock Design Group dated 06.26.2020
- 13. Preliminary plat prepared by Cripe dated 09.09.2021

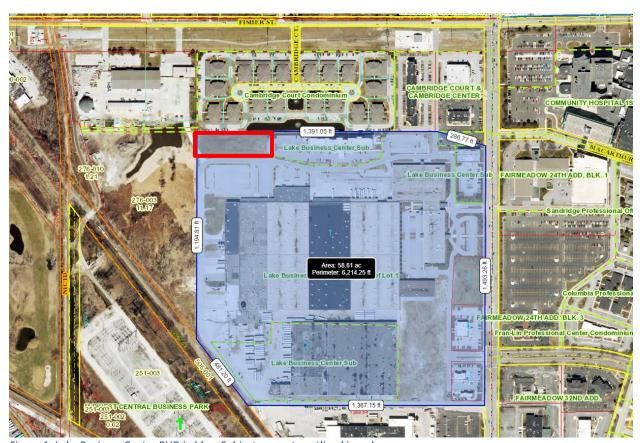


Figure 1: Lake Business Center PUD in blue. Subject property outlined in red.

BACKGROUND

Hospitality Project Services, represented by Cripe Architects and Engineers, has presented plans to construct a four-story, 107 room Home2Suites with a 21-space parking lot at the northwest corner of the Lake Business Center PUD at 9200 Calumet Avenue. The Lake Business Center PUD is an approximately 56-acre parcel of land that includes multiple lots located along Calumet Avenue south of Fisher Street and north of the Pepsi Bottling plant. The PUD contains a mix of uses that includes professional offices, medical offices, restaurants, warehousing and manufacturing, and a 99-room hotel.



Figure 2: Google streetview of subject parcel

The area of the proposed development is currently a 1.489 acre open grass berm with 9 parking spaces, located west of an existing Homewood Suites hotel. The west half of the parcel covers an underground stormwater detention structure. The area is not platted as a separate lot, but is included in the Resubdivision of Lot 1 For Lake Business Center. The site is accessed by a 27' private road established by an ingress-egress easement.

The Lake Business Center was established in 2006 as a lifestyle center development. It has been amended multiple times since then to modify the uses and form of the development and to develop the outlots along Calumet Avenue. It is currently governed by a site plan and a set of sign standards.

The site plan is shown below and shows the subject parcel to be developed as a 153 space parking lot for shared use within the development.

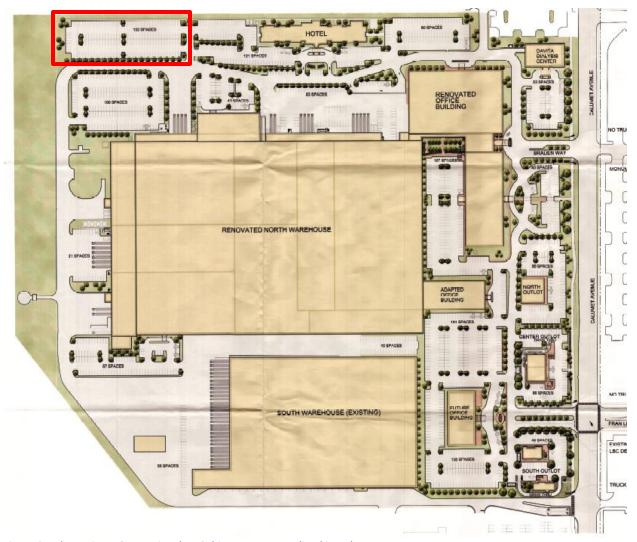


Figure 3: Lake Business Center site plan. Subject property outlined in red.

To construct the proposed hotel, the applicant is requesting three actions:

- 1. Amendment of the Lake Business Center Planned Unit Development to remove the planned parking lot and permit the construction of a hotel.
- 2. A one-lot resubdivision of the Lake Business Center subdivision to plat the subject property as a separate lot
- 3. Approval of a development plan for the proposed Home2Suites hotel

All three actions will require public hearings by the Plan Commission. The Plan Commission can approve the subdivision and the development and will forward a recommendation to the Town Council for action on the PUD amendment.

Analysis

The approval of the Planned Unit Development amendment is a rezoning of the property, which is a legislative action and is left to the discretion of the Town Council upon the recommendation of the Plan Commission.

The criteria for reviewing amendments to the zoning ordinance is established in Indiana Code 36-7-4-601, et seq.

- (1) securing adequate light, air, convenience of access, and safety from fire, flood, and other danger;
- (2) lessening or avoiding congestion in public ways;
- (3) promoting the public health, safety, comfort, morals, convenience, and general welfare; and
- (4) accomplish the purposes of the Indiana statue regarding zoning.

In addition, the Plan Commission is to pay reasonable regard to the Comprehensive Plan. In this instance, the 2010 Comprehensive Plan had identified the Lake Business Center as a mixed-use transit-oriented district under the expectation that a South Shore station would be constructed at its west end. In the ensuing years, the train station was relocated, though, so the proposed plan is no longer applicable.



58 CHAPTER 3: REDEVELOPMENT OPPORTUNITIES

Figure 4: LBC concept plan from 2010 Munster Comprehensive Plan

With respect to the subdivision, the approval is a ministerial decision based on the established criteria of the Munster Subdivision ordinance. Staff has reviewed the plat presented here and finds it to be in compliance with the standards of that ordinance, with the exception of the drainage plans which are still under review and the subject of discussion between the Town and the applicant.

Unlike other Planned Unit Developments in the Town of Munster, there are no development standards included in the PUD ordinances for the Lake Business Center, other than the shared parking minimums and sign standards. The development plan, therefore, defaults to the Munster Zoning Ordinance standards. These are as follows:

i. all off-street parking must be located in the Third Lot Layer;

ii. parking and loading space shall be provided in accordance with Section 26- 6.405.O.1, Section 26-6.405.O.2, and **Table 26-6.405.O-1 (Vehicular Parking Requirements)** and **Table 26-6.405.O-5 (Loading Space Requirement)**, and shall be designed, located, and arranged in accordance with Section 26-6.405.O;

iii. garbage or trash receptacles shall be provided in accordance with Section 26-6.405.0;

iv. landscaping, Screens, and Streetscreens shall be provided as if the property were in Character District CD-5;

v. Buildings must be Setback from the front Lot Line no more than twenty feet (20') from the Enfronting public or private Thoroughfare or Drive Aisle;

vi. Buildings must be oriented toward and be parallel to a public or private Thoroughfare, Drive Aisle, or Open Space;

vii. all public and private Thoroughfares or Drive Aisles must comply with the Thoroughfare standards as if the property were in Character District CD-5, including without limitation, the Public Frontage standards; viii. Building Facades must have an entrance facing a public or private Thoroughfare or Drive Aisle; ix. signage shall comply with the Sign Standards of Division 7 as if the property were in Character District CD-5;

Staff has reviewed the plans preliminarily and finds the project to be in compliance with these standards with the exception of the proposed signage, adherence to the Thoroughfare standards, and some minor items related to lighting, architecture, and landscaping. Staff also notes that the location of the proposed parking lot is to the front of the building, which is typically not permitted. In this instance though, the parking is separated from the building by a drive aisle so that it can be considered a separate parking lot, rather than a parking area for the building.

Staff notes that the required parking for the hotel is 1.25 spaces per room for a total of 133 required spaces. 21 new spaces are proposed. The originally prepared parking plan for the Lake Business Center included 153 spaces on the subject property and was still 216 spaces fewer than required by Town code. As noted these spaces were never developed, so the parking deficit in the development is in fact 369. The elimination of 112 spaces will increase this deficit to 481. The applicant is proposing to use an existing lot to the south to accommodate the hotel's parking needs. Anecdotally, from staff visits to the site, this appears to be viable, since that lot is not as heavily used as others. That being said, staff recommends that a formal letter or agreement be made between the owners of the hotel site and the owners of the adjacent property to ensure that the shared parking is maintained for the life of the hotel.

MOTION

The Plan Commission may wish to consider the following motions:

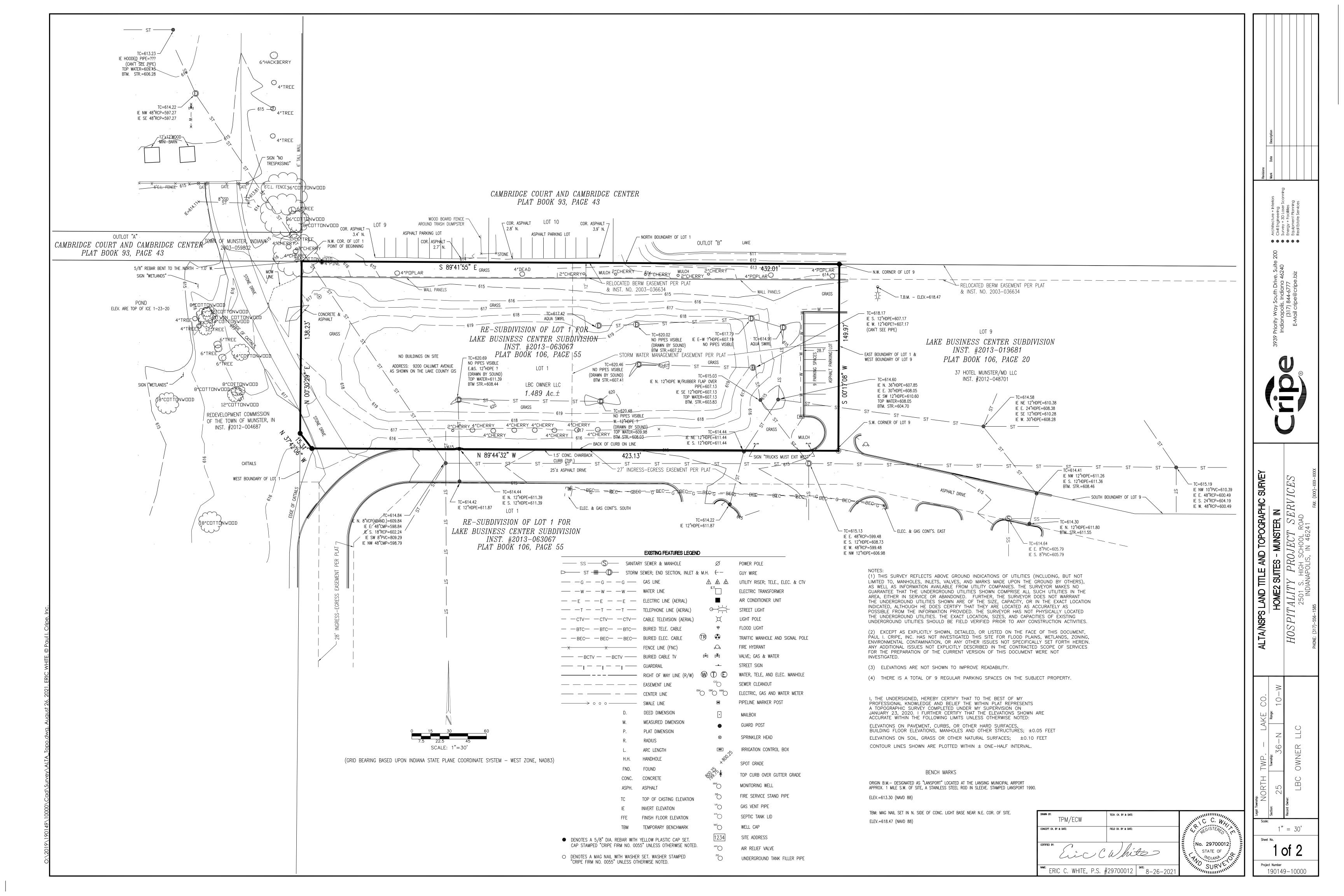
- 1. Motion to schedule a public hearing for PC Docket 21-012.
- 2. Motion to schedule a public hearing for PC Docket 21-013.
- 3. Motion to schedule a public hearing for PC Docket 21-014.

Home2 Suites Munster, Indiana

Project Narrative

The proposed Home2 Suites hotel is a 107 room, 4 story wood framed structure to be built on the northwest corner of the Lake Business Center Planned Unit Development, 9200 Calumet Avenue. The adjacent uses include a residential area on the north and undeveloped land on the west. On the south is an interior access road that provides entry into the parking area and internal circulation to the front receiving area. The site is designed so that a welcoming area is created immediately east of the building including a street style design approach with broad islands including generous walks, street trees and plantings. Shared parking is available on the east and south. On the east 55 spaces are available while on the south 58 spaces are available. On any given day approximately 20 to 30 of these spaces are used. With the 21 new spaces provided in the development area added to the shared parking, the required 134 space count is easily met. Pedestrian crossings are provided to create safe walking circulation to and from the building.

The building exterior incorporate brick in two colors, a limestone first story with vertical elements at the long facades/entry corner and metal panel accents at the parapet and corner transitions in conformance with Munster zoning requirements. The entrance includes a generous Porte cochere and on the southeast a comfortable seating area for people watch or wait for family.



SUBDIVISION

PLA

DETAIL

SCALE:

1"=200"



SURVEYOR'S REPORT

In accordance with Title 865, Article 1, Rule standards for the practice of land surveying opinions are submitted regarding the various this survey as a result of: 12, of the Indiana Administrative Code, establishing minimum in Indiana, effective August 16, 1991, the following observations uncertainties in the location of the lines and corners established and d on

d the lines of the subject real estate is dependent upon the location of the west of 1, the west line of Lot 9 of Lake Business Center Subdivision (Inst. No. page 20), and the north boundary of the 27 foot wide ingress—egress easement of Lot 1 of Lake Business Center Subdivision and said Lake Business Center of the west

The location of the plats for Lake Business Center Subdivision and the Re-Subdivision of Lot 1 for Lake Business Center Subdivision were established from holding the platted angles and distances and holding a yellow capped rebar found and accepted as the northeast corner of Lot 8 and rotating it to fit a 3/4 inch iron pipe found and accepted as the southwest corner of Lot 1. Several other monuments were found near the corners of the lots within the plat but none of them fit together. If some of the other found monuments were used to fix the location of the plat it would create a possible overlap of 9 to 10 feet with the plat to the north (Cambridge Court and Cambridge Center) based on occupation and monuments found along the line between Lake Business Center Subdivision and Cambridge Court and Cambridge Center.

to Calumet easement

Occupation evidence is as shown on the wisubject real estate. There is an asphalt pof the property. It appears to be used by cuts across the southwest corner of the prowned by the Town of Munster. There is a stone to a property t

The within plat of survey was prepinformation disclosed in said docu This survey is classified as an urban survey. 0.07 feet + 50 ppm, as defined in 865 l.A.C. out the benefit of a plats and deeds The acceptable 1-12-7. f current title and a s were provided by relative positional accuracy is subject to any Search Technologies for an urban

WHITE PS	icch		ECW	
WHITE PS #29700012 ME: 8_28_2021	White	FELD CK. BY & DATE:	TECH, CK, BY & DATE:	
SIN VOX	STATE OF STA	Signature of the state of the s	MAN C C. WHITE	

TPM/

Mannania.									
									_
				Legal Tow	nship:				
Project Number		Sheet	Scale:		NORTH	TWP.	_ LA	KE (CO.
19(₹		No.		Section:		Township:		Range:	
ject Number 190149	2		1"		25	3	6-N		10-W
9-1	of		П	Record 0	wner:				
-10000	2		30'		LBC	OWNE	R LLC		
)									

ALTA/NSPS LAND TITLE AND TOPOGRAPHIC SURVEY HOME2 SUITES - MUNSTER, IN HOSPITALITY PROJECT SERVICES

FAX: (XXX)-XXX-XXXX



E-Mail cripe@cripe.biz

Architecture + Interiors Civil Engineering Survey + 3D Laser Scanning Energy + Facilities Equipment Planning Real Estate Services

Revisions		
Mark	Date	Description

This is to certify that this map of 2021 Minimum Standard Detail ReALTA and NSPS, and includes Iten was completed January 23, 2020 I, the undersigned hereby certify that to the baccurately represents a survey performed on Jestate and that said survey was performed in Code establishing minimum standards for the udes Item 3, 2020 up or plat and the Requirements for Items 1, 2, 3, 4 that to the best of my professional knowledge and belief erformed on January 23, 2020 and August 25, 2021 of the performed in accordance with Title 865, Article 1, Rule 1 hards for the practice of Land Surveying in Indiana. the survey on which it is based were made in accordance with the for ALTA/NSPS Land Title Surveys, jointly established and adopted by 4, 5, 7(a), 8, 9, 11, and 13 in Table A thereof. The field work t 25, 2021. the volume the within de within de within de of the Ac nin plat n described real Administrative

Certify to:

Hospitality Project S

LAND DESCRIPTION

The following description is based on a survey performed by Cripe and certified by Eric C. White, P.S. No. 29700012, dated August 26, 2021, Job No. 190149—10000. Part of Lot Number 1 of Re—Subdivision of Lot for Lake Business Center Subdivision, an addition to the Town of Munster, Lake County, Indiana, as per plat thereof, recorded as Instrument No. 2013—063067, Plat Book 106, Page 55, in the Office of the Recorder of Lake County, Indiana, more particularly described as follows:

BEGINNING at the northwest corner of said Lot 1; thence South 89 degrees 41 minutes 55 seconds East (gribearing based upon Indiana State Plane Coordinate System — East Zone, NAD83) along the north boundary of said Lot a distance of 432.01 feet to the northwest corner of Lot 9 of Lake Business Center Subdivision, recorded as Instrument No. 2013—019681 in said Recorder's Office and a 5/8 inch diameter rebar with yello cap stamped "Cripe Firm No. 0055" (hereinafter referred to as "rebar"); thence South 00 degrees 17 minutes seconds West along the west line of said Lot 9 and the Southerly extension thereof 149.97 feet to north boundary of an ingress and egress easement as shown on said Re—Subdivision and a mag nail with washer stamped "Cripe Firm No. 0055"; thence North 89 degrees 44 minutes 32 seconds West along said north boundary 423.13 feet to a "rebar"; thence North 37 degrees 42 minutes 06 seconds West 15.31 feet to the west boundary of said Lot 1 and a "rebar"; thence North 00 degrees 30 minutes 29 seconds East along said west boundary 138.23 feet to the POINT OF BEGINNING, containing 1.489 acres, more or less. onds East along said seconds East (grid north boundary of ar with yellow
17 minutes (
to north 80

I, further certify that the subject outside the 0.2% annual chance f Panel Number 180139 0117 E, Toprepared by the Federal Emergence report is subject to map scale ur Flood Insurance Rate Map. t property is located within an unshaded Flood Zone X (areas determined to be floodplain) as plotted by scale from "FIRM", Flood Insurance Rate Map, Community Town of Munster, Lake County, Indiana, effective date, January 18, 2012, as ncy Management Agency. The accuracy of any flood hazard data shown on this uncertainty and to any other uncertainty in location or elevation on the referenced

Availability and condition of reference monuments;
Clarity or ambiguity of the record description used and the lines of the subject tract with adjoiners' lines;
Occupation or possession lines;
The relative positional accuracy of the measurements; of adjoiners' descriptions and

a survey of a new parcel of land that Subdivision, recorded as Instrument No. is part of Lot 2013-063067, 1 of the Re-, Plat Book 10 Re—Subdivisioin 106, page 55.

This is Center

of Lot _ of Busin

The location of the corners and the and north boundaries of said Lot 1 2013-019681, Plat Book 106, page as shown in said Re-Subdivision of Subdivision.

The basis of bearings is Indiar State Plane Coordinate System West Zone (NAD83)

The north and west lines of the subject prop Re—Subdivision of Lot 1 of Lake Business Ce west line of Lot 9 of said Lake Business Cer contiguous with the north boundary of the in Lake Business Center. subject property are contiguous with the west and north lines of said Business Center. The east line of said subject property is contiguous with the Business Center Subdivision. The south line of the subject property is ary of the ingress—egresses easement shown on said Re—Subdivision and said

Avenue (public right of way) through the platted ingress—egress

The site has access

within be parkin within survey. There are no fences located alon t parking area that is located as much as 28.7 f by the east adjoining hotel property. There is a property that appears to allow access to a prop ng the boundary of the feet onto the east side e access drive that of the north that is

(gaps and overlaps) between the subject property and the adjoining plats and

There are no major discrepanci

2501 S. HIGH SCHOOL ROAD INDIANAPOLIS, IN 46241 PHONE: (317)-556-1585

3939 Priority Way South Drive, Suite 200 Indianapolis, Indiana 46240 (317) 844-6777



Telephone 317.844.6777

www.cripe.biz

Updated Parking Analysis for Lake Center Business PUD

3939 Priority Way South Drive, Suite 200, Indianapolis, Indiana 46240

DATE: August 25, 2021

PROJECT: Home 2 Suites

NEAREST ADDRESS: 9200 Calumet Avenue

Munster, IN 46321

ENGINEER: Cripe

CRIPE PROJECT NUMBER: 190149-10000

1.0 Introduction

A parking analysis report based on the PUD of the Lake Business Center Master Plan in Munster; Indiana as compared to the town standard of parking. This comparison includes parking space count with the proposed Home2 Suites hotel and current with the Homewood 2 Suites hotel. The previous parking analysis map used for comparison was provided by the Town of Munster Planning Department completed by OKW architects dated 2015 The PUD was reviewed and found to be silent on parking requirements, therefore the 2019 Zoning Code was used to determine parking count by use. The OKW plan shows the Lake Business Center to be 485 spaces under the town ordinance.

2.0 Project Description

2.1 General Description

The proposed hotel is situated in the Northwest section of the Lake Business Center. This is a SD-PUD district in the town of Munster. To the south of the project is a parking lot and a warehouse. To the east is the Homewood Suites hotel, the west is open space and the public works department, and to the north is multi-family residential.

Hilton Brand hotels standards requires one parking spaces per guest room for any new build hotel. The Home2 Suite will have 107 rooms. The proposed zoning ordinance requires 1.25 spaces per room.



Telephone 317.844.6777

3939 Priority Way South Drive, Suite 200, Indianapolis, Indiana 46240

www.cripe.biz

2.2 Existing Conditions

The existing condition of the site is currently a green space with grass as the vegetation. In the master plan, the green space is transformed into a parking lot with 153 parking spaces and landscape islands. On the proposed PUD plan, there are several different types of buildings and 1489 shared total parking spaces.

2.3 Proposed Conditions

The proposed parking lot in the PUD shows a maximum of 153 parking spaces on the proposed hotel lot. The Home2 Suites parking includes 21 spaces on the 1.489 acres site. Shared parking with lot to the south and the Homewood Suites is anticipated for the new Home2 Suites hotel.

New parking is required to meet town code of standard parking requires. Per town code, the Lake Business Center must have 1981 parking spaces when fully utilized. The original plan allocated 268 spaces for a hotel which is sufficient for a 214-room hotel. The Homewood Suites was added with 99 rooms requiring 124 parking spaces leaving 144 spaces unallocated. With the addition of the 107 Room hotel requiring 134 spaces then 10 spaces of the original 268 allocated could be utilized for the Home2 Suites hotel. The Homewood Suites and Home2 Suites hotel combined requires per ordinance 258 parking between the two.

The PUD site includes 1489 parking spaces before the hotel. This does not meet with the town parking standards code with the variety of building uses in the PUD. After the hotel, the number of parking spaces would still be under the town requirements. The master plan proposal falls short of these numbers as well.

3.0 Conclusion

Table 1 shows a comparison of the parking count to the requirement per the town code. The first column is according to the 2015 study, with the second adding in Homewood Suite and then the third column is the addition of the Home2 Suites is incorporated into the Site Tabulations, Lake Business Center is 492 under spaced for town code. The outcome is the same after Home2 Suites is incorporated in the site tabulations.



Solutions by Design Since 1937

Telephone 317.844.6777

3939 Priority Way South Drive, Suite 200, Indianapolis, Indiana 46240

www.cripe.biz

Ordinance required Parking Counts - 2015 plans, adding Homewood Suites and Home2 Suites

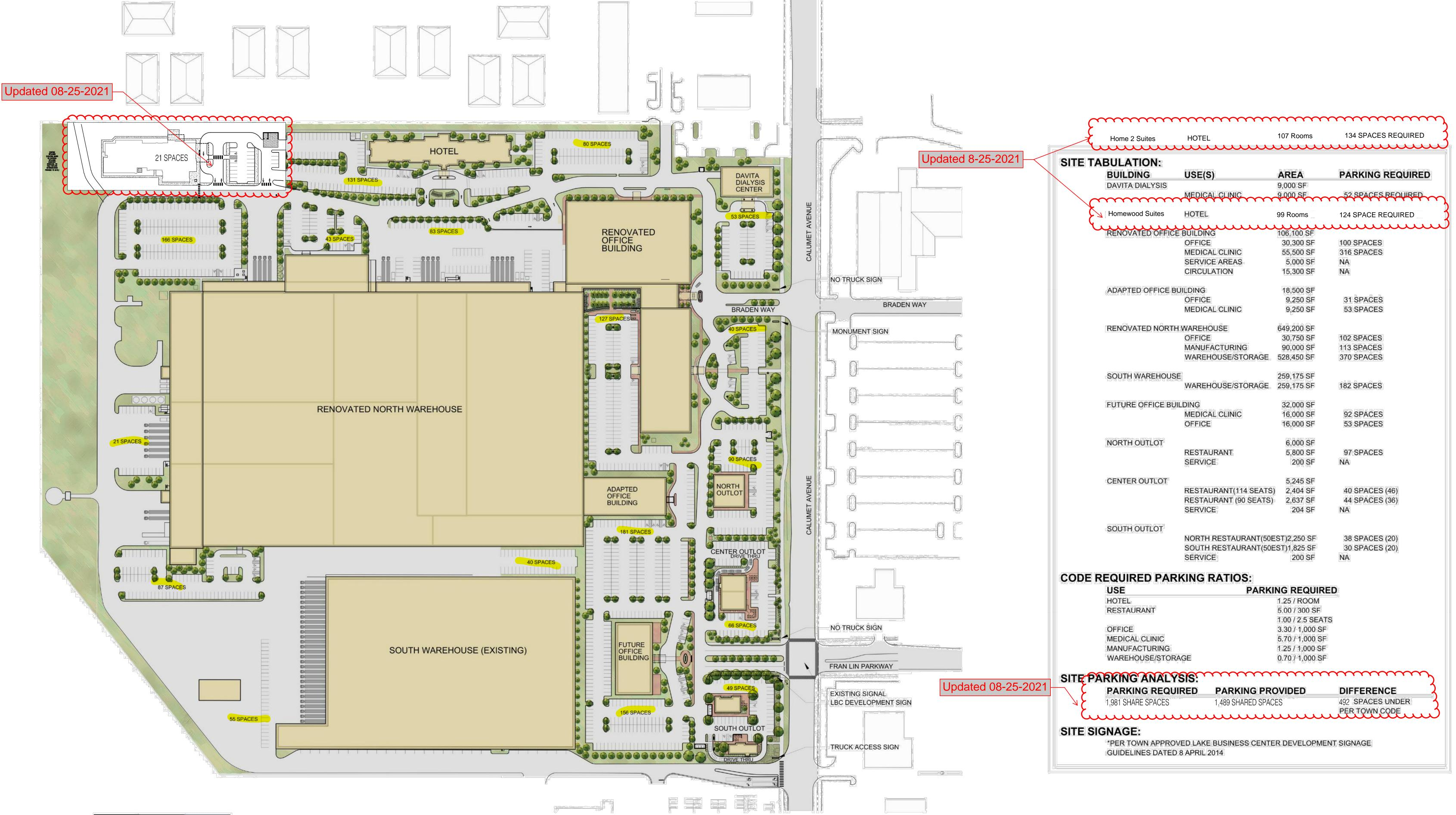
Use	Code Requirement	Ordinance required PUD Master Plan Parking Analysis - dated 2015	Added Home2 Suites - ordinance required	Total Provided Spaces (Allocated by proximity)
Medical Clinic	5.70/1000 SF	52	52	53
Hotel - Homewood Suite = 99 rooms	1.25/room	268	124	131
Renovated Office Building				
Office	3.30/1000 SF	100	100	80
Medical Clinic	5.70/1000 SF	316	316	167
Adapted Office Building				
Ofice	3.30/1000 SF	31	31	31
Medical Clinic	5.70/1000 SF	53	53	150
Renovated North Warehouse - Manufacturing				
Office	1.25/1000 SF	102	102	130
Manufacturing	1.25/1000 SF	113	113	166
Warehouse/Storage	0.70/1000 SF	370	370	104
South Warehouse - Storage	0.70/1000 SF	182	182	95
Future Office Building				
Medical Clinic	5.70/1000 SF	92	92	92
Office	1.25/1000 SF	53	53	64
	5.00/SF or 2.5/seat			
North Outlot - Restaurant	(whichever is greater)	97	97	90
	5.00/SF or 2.5/seat			
Center Outlot - Restaurant	(whichever is greater)	84	84	66
	5.00/SF or 2.5/seat			
South Outlot - Restaurant	(whichever is greater)	68	68	49
Home2 Suites Hotel - Proposed	1.25/room	0	134	21
		Total	Total	Total
		1981	1971	1489



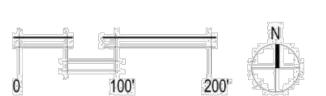
Telephone 317.844.6777

3939 Priority Way South Drive, Suite 200, Indianapolis, Indiana 46240


www.cripe.biz







SIMBORG DEVELOPMENT, INC.



OKW Architects

MUNSTER, INDIANA

BENCHMARK INFORMATION: (NAVD 1988)

ORIGIN B.M.- DESIGMATED AS "LANSPORT" LOCATED AT THE LANSING MUNICIPAL AIRPORT APPROX. 1 MILE S.W. OF SITE, A STAINLESS STEEL ROD IN SLEEVE. STAMPED LANSPORT 1990. ELEV.=613.30 (NAVD 88)

LAKE COUNTY, INDIANA

TBM: MAG NAIL SET IN N. SIDE OF CONC. LIGHT BASE NEAR N.E. COR. OF SITE. ELEV.=618.47



SOILS LEGEND:

MAUMEE LOAMY FINE SAND, O TO 1 PERCENT SLOPES RENSSELAER LOAM, CALCAREOUS SUBSOIL VARIANT

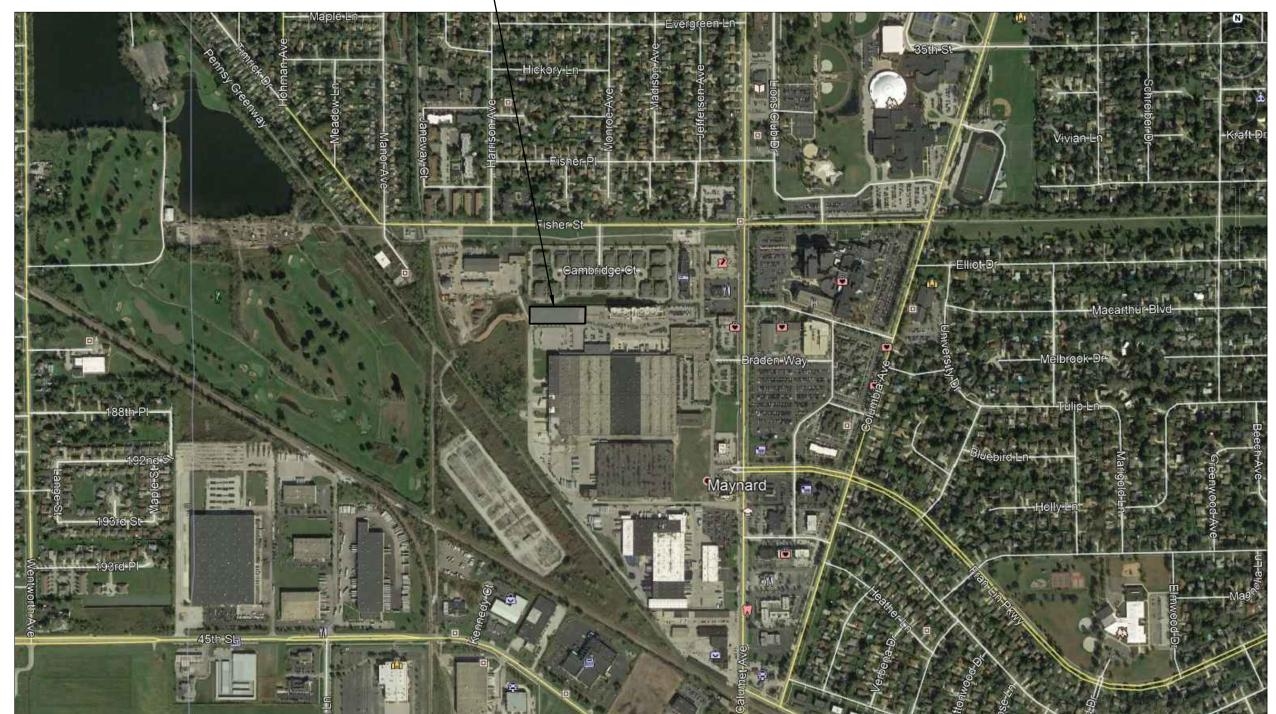
SOILS MAP

NOT TO SCALE

GENERAL NOTES:

- 1. UTILITY RELOCATIONS REQUIRED BY THE PROJECT SHALL BE THE RESPONSIBILITY THE PROPOSED RIGHT-OF-WAY LINE.
- 2. NO EARTH DISTURBING ACTIVITY MAY COMMENCE WITHOUT AN APPROVED STORMWATER MANAGEMENT PERMIT.
- 3. DAMAGE TO THE EXISTING RIGHT-OF-WAY SHALL BE RESTORED/REPAIRED TO THE SATISFACTION OF THE CITY AT THE COMPLETION OF THE PROJECT. THE CONTRACTOR IS ENCOURAGED TO INSPECT THE RIGHT-OF-WAY WITH THE CITY PRIOR TO THE START OF THE CONSTRUCTION TO DOCUMENT THE EXISTING CONDITION OF THE RIGHT-OF-WAY.

PROJECT LOCATION: -



PROJECT LOCATION MAP

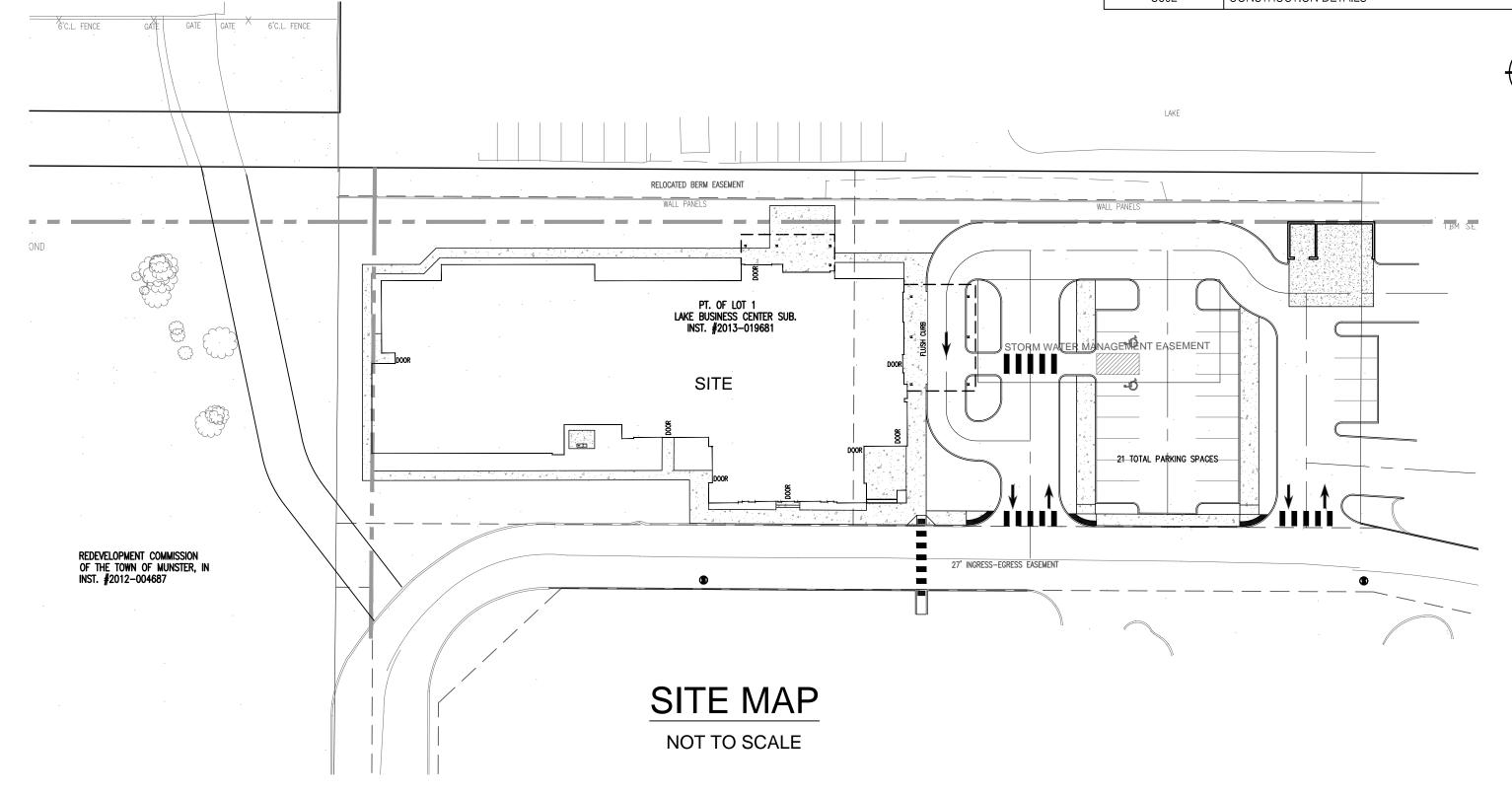
NOT TO SCALE

HOME 2 SUITES BY HILTON TOWN OF MUNSTER, INDIANA LAKE BUSINESS CENTER

CIVIL ENGINEER:

SHREWSBERRY & ASSOCIATES, LLC 7321 SHADELAND STATION WAY, SUITE 160 INDIANAPOLIS, IN 46256 (317)983-2109 kbuck@shrewsusa.com

	Sheet Index
Sheet Number	Sheet Title
C100	COVER
C101	EXISTING CONDITIONS AND DEMOLITION PLAN
C201	SITE PLAN
C301	GRADING PLAN
C401	UTILITY PLAN
C501	SANITARY PLAN AND PROFILE
C502	STORM PLAN AND PROFILE
C503	STORM PLAN AND PROFILE
C504	STORM PLAN AND PROFILE
C601	STORMWATER POLLUTION PREVENTION PLAN
C602	STORMWATER POLLUTION PREVENTION DETAILS
C701	STORMWATER POLLUTION PREVENTION NOTES
C801	CONSTRUCTION DETAILS
C802	CONSTRUCTION DETAILS



LEGAL DESCRIPTION

LAKE BUSINESS CENTER SUB. INST. #2013-019681

UTILITY CONTACT INFORMATION:

PUBLIC WORKS:

DEPT. OF PUBLIC WORKS 1005 RIDGE ROAD MUNSTER, IN 46321 (219)836.6970

TELEPHONE:

302 SOUTH EAST ST. CROWN POINT, IN 46307 (219)662.4418

GAS & ELECTRIC:

3939 PRIORITY WAY S. DRIVE, SUITE 200

1460 EAST 15TH AVE. GARY, IN 46402 (219)886.5510

SURVEYOR:

INDIANAPOLIS, IN 46240

CRIPE ENGINEERING

ERIC WHITE

(317)844-6777 cripe@cripe.biz

CABLE:

COMCAST 844 169TH STREET HAMMOND, IN 46324

JOB No. 19-0161

SHEET

PREPARED BY:

SHREWSBERRY & ASSOCIATES, LLC 7321 SHADELAND STATION WAY, SUITE 160 INDIANAPOLIS, IN 46256 (317)841-4799

shrewsberry 7321 SHADELAND STATION, INDIANAPOLIS IN 46256 (p) 317.841.4799 (f) 317.841.4790 shrewsusa.com

DATE: 7/22/2021 E-MAIL: mwallace@shrewsusa.com

